


VOLUME 53 | NUMBER 4 | OCT-DEC 2009





Climber peers into the bergschrund, Palisade Glacier, August, 1960

photo by Tom Ross

ECHOS from the

by Kathy Rich


It's been a great summer for Sierra trips this year! There's been some weather interfering with our plans, but the rains greened up the meadows and brought out the wildflowers. On July 25th, we had a list finish celebration for Daryn Dodge on Cirque Peak, with a party in Independence afterward (thanks to Corinne and Bill Livingston). About 25 climbers, many of whom were from the Bay area, were in attendance (see summit photo on the SPS website). Corinne is hoping to finish the list sometime next year....

A new list finish idea became a reality with the amazing accomplishment of Matthew Holliman, who on August 7th finished climbing all the peaks on the SPS list as day hikes. Matthew has been an active participant in the annual week-long Sierra Challenge, initiated in 2001 by Bob Burd (see article in this issue). Bob hopes to finish day hiking the SPS list himself next year.

We'd like to welcome new members Marlen Mertz, Lori Williams, Louise Wholey, Donna Elliot and Neil Jenkins. Eric Schumacher renewed his subscription to the Echo. I would like to suggest that leaders of our trips approach and encourage any trip participants that are not already SPS members to send in their membership application and Echo subscription as soon as they become qualified.

Thanks to Greg Mason (Outreach /5th member), a new email distribution list for sending out the electronic version of the Echo has been set up using Google Apps. It was becoming increasingly important to relieve our hardworking Editor of the Echo, Sara Danta, of this task. If you requested a paper copy of the Echo, you will still receive one in the mail as usual. Please don't be alarmed if you receive an electronic Echo as well. Also thanks to our webmaster Larry Hoak, for solving the List Serve problem and for adding new material and keeping the website up to date.

From conversations with a number of currently active SPS climbers, there is interest in revitalizing the Mountaineer's List. According to the SPS website, no updates



have been made since March, 2006. As permit sizes restrict the number of participants on trips, there may be less need than in the past for such a list. However, leaders can still benefit from assurance as to the competency of their trip applicants, plus it would provide incentives for the current batch of strong young climbers to extend their experience and skills in mountaineering.

If you haven't been already, I'd recommend a visit to the Eastern Sierra Museum in Independence. There are a number of interesting exhibits, including the special exhibit honoring Norman Clyde. The exhibit tells of Norman's life and times in the Sierra, which included many first ascents of the peaks we all strive to climb. Many of the materials were assembled through the efforts of Bill Oliver, our SPS historian. Bill also gave a presentation locally at Glen Dawson's retirement home in Pasadena that was very well attended. Glen is one of the original Sierra peaks climbers and is now 97 years old. Glen answered questions and chatted with the audience afterward

Please make a note on your calendars that the SPS Banquet will take place on Saturday, January 30th at Taix Restaurant. Paul Garry, an active local SPS climber who's also involved in WTC, will be the featured speaker. Paul will tell us about his climb last year of Cho Oyu, an 8000 meter peak in the Himalayas.

The next MC meeting will most likely be held in November. All are welcome! Please contact me with any comments or suggestions you might have at: KathrynAR-ich@gmail.com.

Management Committee Meeting Minutes

SIERRA PEAKS SECTION

Management Committee Meeting Minutes Held Tuesday, May 19, 2009 at the home of Dan Richter

The meeting was called to order at 19:30.

In attendance were: Kathy Rich (Chairperson), Henry Arnebold (Treasurer) Doug Owens (Secretary), Greg Mason (Fifth Officer), and Dan Richter.

- 1.1 The minutes of the previous minutes were presented and approved.
- 1.2 Kathy announced that the LTC has decided that M-level leader candidates do not necessarily need to be evaluated by an assistant leader who has had an M or E rating for at least 2 years. Evaluators with sufficient experience who have attained their rating less than 2 years ago may be proposed to the LTC.

The next Echo newsletter deadline is 22 May, 2009.

- 2.1 The board voted to approve a list of trips submitted by Barbee and Larry Tidball.
- 2.2 Approved a motion authorizing Patty Kline to make a reservation for the next SPS banquet for 30 January, 2010 and to ask Paul Garry if he would like to give a presentation at the banquet.
- 2.3 Kathy said that Marlen Mertz suggested using meetup.com to promote SPS outings. The board agreed that a link on

meetup.com to the SPS outings page would be fine, but more information about the idea would be needed for additional board action

- 2.4 The board discussed an idea from Virgil Popescu that the SPS start a newsletter exchange with the American Alpine Club. It was agreed that this was an excellent idea.
- 3.1 Kathy reported that Virgil Popsecu told her that the Angeles Chapter approved the most recently proposed SPS bylaw revisions. The board discussed the current by-law requirement of a 2/3 vote by the membership to approve such a change. The board thought that such a vote would be submitted with the SPS Banquet reservation forms and therefore tabled this item for the next meeting in August.

The meeting adjourned at 20:23

MEETING INFORMATION

The SPS Management Committee will hold meetings every quarter at a location to be determined. Please contact SPS Chair Kathy Rich at kathrynarich@gmail. com for meeting times, date and place.



The Sierra Peaks Section maintains a website at http://angeles.sierraclub.org/sps.

FROM THE EDITOR

The Sierra Echo is a quarterly publication of the Sierra Peaks Section of the Sierra Club's Angeles Chapter. For more information, see the back of this newsletter. All questions, copy and photo submissions should be directed to **Sara Danta**, **Editor**, **The Sierra Echo**, preferably via email at **s_wyrens@yahoo.com**. Mailing address is 9741 Reseda Blvd., Unit 46, Northridge, CA 91324. The Echo will also be available as a PDF download at the SPS website and via a link to all SPS members opting for this method.

SPS List Serve

You can find the information you need as a subscriber by checking out our listserv support site. Go to this address to enroll for the SPS E-mail list service: http://angeles.sierraclub.org/sps/listserver.htm.

SPS Treasurer's Report 2nd Quarter 6/30/2009

Checking Account

Income

Echo	655.00
Echo Add	5.00
Peak List	<u>1.00</u>
	\$661.00


Balance on 3/31/2	0093,719.94
Income	<u>661.00</u>
	\$4380.94
Expenditures	<u>221.62</u>
_	\$4,159.32

Savings Account

Balance on 3/31/2009	4,960.23
April interest	2.04
May interest	2.11
June interest	<u>2.04</u>
	\$4,966.42

Expenditures

Printing	207.87
Postage	<u>13.75</u>
	\$221.62




August 30, 1947

July 20, 2009

In Memory of Maynard Grant Brandsma

Durango resident Maynard Grant Brandsma died Monday, July 20, 2009 of cardiac complications on Long's Peak (elevation 14,255 ft.) in Rocky Mountain National Park. He and his daughter Natalie were approximately 200 feet from the summit. He had never before had an indication of heart-related problems. Maynard was sixty-one.





Natalie took this picture about an hour before Maynard died. Maynard had told Cheryle (his wife), that when he died he wanted to be in the mountains, he wanted to be healthy, and he wanted it to be sudden. He got his last wishes.

Granite Frontiers: A Century of Yosemite Climbing

June 12-October 4, 2009

This great exhibit now at the Autry Museum (next to the Griffith Park Zoo): It includes early Sierra Club Rock Climbing Section climbs in the Valley. Lots of terrific videos too. Glen Dawson's voice is heard around "the campfire ring."

http://www.autrynationalcenter.org/granitefrontiers/

Bill Oliver and legendary mountaineer <u>Glen</u> <u>Dawson</u> with Norman Clyde, at the Eastern California Museum in Independence.



The museum is hosting a spectacular exhibit this summer and fall (through the end of the year)

Below are links to two photo galleries for Bill Oliver's (with Glen Dawson) recent presentations "Norman Clyde - Climbing & Guiding with the Sierra Club".

At ECM: http://gnarlybill.smugmug.com/gallery/9024901_yU56Z#603583299_P5PSi

At Pasadena: http://gnarlybill.smugmug.com/gallery/9030104 ABg35#603585586 5CkKr

CLASSIFIEDS

Submitted by Rick Jali

I have a box of Past Echos, dating from Volume 6, #5 (October 1962) to the present. There are some of the early issues missing. Before I send them all to the recycling bin, I would like to ask you if you have any use for them, possibly as an aditional "library" someplace for local reference by SPS'ers who do not have this reference at present.

I will give you the box (about 17' by 9' by 8), but do not want to pay shipping on it. The best arrangement would probably be to have some SPS'ers pick it up when they are up here on a trip to the Sierra. I live in Mammoth Lakes full time and could provide directions to my place. Please let me know if there is interest in this.

Sierraly, Rick Jali - rikko@qnet.com

Submitted by Joe Wankum:

The USGS and the US Forest Service have recently (2008) published an atlas of topo maps covering most of the Sierra. I believe it is selling for \$36 (before tax) and contains around 117 of the 7-1/2' maps, reduced to fit on 8-1/2 x 11 paper. The map scale is 1:63,360 (or 1 inch = 1 mile) (which I believe is the same as the Alaska maps). A dozen of the maps have a contour interval of 60'; several dozen have 100'; the rest are 80'.

The result is a series of maps that cover the same land area as the 7-1/2' maps (1/4 of an older 15' map) but are otherwise similar to the older 15' maps. If you tape four of the new maps together, you end up with something that is comparable to a 15' map.

Similar atlases of the Angeles National Forest and the San Bernardino National Forests were published several years ago.

The USGS has now changed from 30' to 15' to 6' (1:24,000) to 7-1/2' (1:24,000) to 7-1/2 (1:63,350). What next?

FOR SALE

A set of Sierra Club Bulletins: 1907, 1909, 1910, 1914, 1923, and 1927-1950 complete less 1934 and 1948. Lots of Ansel Adams and first ascents. 27, all in nice condition. \$200

Hardbound set of the first Bulletins, 1893-1905. In five volumes published by the Sierra Club in 1950, with a new preface by David Brower. Like new, \$250.

Jon Inskeep (818) 790-5461 or inskeepsjs@yahoo.com

Daryn Dodge Celebrates Completing the SPS List on Cirque Peak, July 25th, 2009

On Saturday morning, July 25th, about 25 eager climbers assembled at the Cottonwood Pass trailhead to accompany Daryn Dodge (from Davis, CA) for a celebratory hike to Cirque Peak. After many years of effort, Daryn had only this one last peak left to climb on the SPS list (which comprises 248 in all). Daypacks brimmed with champagne, cookies, fruit and other goodies for a traditional SPS list finish party on the summit.



Congratulations, Daryn!

Article on Daryn's accomplishment next issue!

Don't miss the SPS Annual Banquet: Saturday, January 30th 2010

PAUL GARRY, accomplished international mountaineer and SPS member, will give a presentation of his climb of Cho Oyu, summiting in October of 2008 from the

east (China Side). This is the sixth highest peak in the world at 26, 906'. See banquet flyer NEXT ISSUE and as always, on our website.



by Harry Langenbacher

Before you climb a peak, please check out my web page at http://sum-mitregister.org or Steve Eckert's at http://climber.org/data/SierraPeaks/RegisterNeeds.html.



Leadership Training Committee 2009/10 Schedule of Activities



Leadership Training Program Seminar

Oct 3	Fall LTC Seminar	Steve Botan
April (TBD)	Spring LTC Seminar	Steve Botan

Wilderness First Aid http://wildernessfirstaidcourse.org

Oct 30-Nov 1 Wilderness First Aid Course, Harwood Lodge S. Schuster

Navigation Practices and Checkouts

	nces and encentuals	
Sept 27	I/M/E Grinnell Ridge Navigation	Robert Myers
Oct 10	Beginning Navigation Clinic	Diane Dunbar
Oct 18	I/M, Indian Cove, Joshua Tree	Robert Myers
Nov 14-15	I/M Indian Cove, Joshua Tree	Robert Myers
Dec 5	Mt. Lowe Beginning Navigation Clinic	Diane Dunbar
Dec 13	I/M/E Warren Pt Navigation	Robert Myers
Jan 9-10	I/M/E Warren Pt Navigation	Robert Myers
Apr 17-18	I'M Indian Cove Navigation	Robert Myers

Rock Practices and Checkouts

Sept 30	M/E R - Advanced Mountaneering Program 1st of 4	Dan Richter
Oct 3	M/E R - Advanced Mountaneering Program 2nd of 4	Dan Richter
Oct 10	M/E R - Advanced Mountaneering Program 3rd of 4	Dan Richter
Oct 17-18	M/E R - Advanced Mountaneering Program 4th of 4	Dan Richter
Nov 21	M/E Stoney Point Workshop/Checkoff	Ron Hudson

Various Dates M/E P Vertical Adventures

(This is not a Sierra Club activity, but can prepare candidates for rock checkoffs.) http://www.verticaladventures.com/

Snow Practices and Checkouts

Jan 30	M/E Local Baldy Snow Practice	Nile Sorenson
Feb13	M/E Local Baldy Snow Practice	Nile Sorenson

Snow travel, avalanche, and related training - Kurt Wedberg's Sierra Mountaineering International (This is not a Sierra Club activity, but can prepare candidates for snow checkoffs.) http://sierramountaineering.com

Environmental Awareness

Look at the Chapter's Schedule of Activities for outings sponsored by the Natural Science Section, such as the Hundred Peaks Section. Check also the LTC website. The LTC website has a calendar of events & info about training not offered by the Sierra Club: http://angeles.sierraclub.org/ltc/

Outings

The Sierra Peaks Section maintains a website at http://angeles.sierraclub.org/sps.

Contact info for the leaders of these trips appears in the main Sierra Club Schedule or, if signing up via our website, click on leaders name and a link will take you to leaders email address. To apply as a participant on an outing, send a SASE (or email if requested), SC member number, experience resume, conditioning routine, home and work phone numbers, email address (if applicable), rideshare information and, **for restricted trips only,** the medical information form. All outings designated MR or ER are restricted trips open only to Sierra Club members with the appropriate rock or snow skills. Participants are required by the National Sierra Club to complete the medical information form, available at http://sierraclub.org/outings/national/participantforms/forms medical. For all trips, standard or restricted, all participants on Sierra Club outings are required to sign a standard liability waiver. If you would like to read the Liability Waiver before you choose to participate on an outing, please go to: http://sierraclub.org/outings/chapter/forms/, or contact the Outings Department at (415) 977-5528 for a printed version.

Aug 28-30 | Fri-Sun SPS MR: Gayley Peak (13,510'), Temple Crag (12,999')

Climb two fine peaks in the Palisades. Friday hike in from Glacier Lodge to Third Lake on trail (4.75 mi, 2,600' gain). Saturday ascend Contact Pass and traverse to Glacier Notch to climb Gayley via the Southwest Ridge "Yellow Brick Road" (5.5 mi rt and 3,400' of gain). On the return, we will ascend the southeast face of Temple Crag (0.6 mi rt and 1,100' of gain) and then return to camp. Sunday pack out to cars. These peaks require comfort on talus, scree, and third class terrain. Sierra Club membership, helmet, waiver and

medical questionnaire are required. Send email (preferred) or SASE with conditioning/experience to Ldr: PAUL GARRY. Asst: GREG MASON

Aug 28-31 | Fri-Mon HPS/SPS I: Clouds Rest (9526') to Half Dome (8835')

Rerun of spectacular backpack last year: 17 mi, 3600' gain, 4800' loss. Strenuous but comfortably paced, unrushed 4 day backpack from Tenaya Lake to Yosemite Valley. Must be comfortable with steep exposed route holding cables. Email leader with H&W phones, recent conditioning to Ldr: DIANE DUNBAR, Asst: GARY BICKEL.

Aug 29 | Sat

SPS

ER: Mt. Humphreys (13,986'): Strenuous 17 mi, 5000' gain dayhike via Piute Pass for a fast, small, skilled group to climb cl 4 emblem pk. Restricted to SC members on Mnteers List or equiv. Must complete medical form. Send recent experience and conditioning, carpool info, SC#, and e-mail or 2 sases to Ldr: TINABOWMAN. Co-ldrs: TOM MCDONNELL, TOM BOWMAN.

Aug 29-31 | Sat-Mon WTC, SPS

I: Four Gables (12,720'), Pilot Knob N
(12,245') Saturday meet at North Lake trailhead and pack in 8 miles and 2,500 feet of gain over Piute Pass to camp at Desolation Lake. Sunday climb via xc Four Gables 3 miles, 1,300 feet gain, Pilot Knob 5.5 miles and 1,900 feet gain and return to Desolation Lake basecamp 3 miles. Monday pack out to trailhead. WTC or equivalent experience required. Send e-mail with WTC info and group, recent experience. to Ldr: CHARLES IRVING Co-Ldr: DANIEL KINZEK

Sept 5-7 | Sat-Mon, SPS, WTC MR: East Vidette (12,356'), Enjoy Labor Day weekend in Sequoia National Park climbing a prominent landmark peak along the John Muir and the Pacific Crest Trails. Sat backpack from Onion Valley over Kearsage Pass to camp (7 miles, 2,600' gain, 2,200' loss). Sunday climb 3rd class ridge to summit (2.75 miles, 2,800' gain). Backpack out Monday with optional climb of Mt Bago or Mt Gould. Restricted to Sierra Club members with suitable 3rd class rock experience. Helmet and completed medical questionnaire required. Send email with experience and conditioning, \$5.00 permit fee, Sierra Club number, day/evening phone and rideshare info to: Ldr: MARLEN MERTZ, Assistant: ASHER WAXMAN

Sept 11-13 | Fri-Sun

SPS

I: Giant Sequoia Redux: Leisurely paced day hikes to four easy, unlisted peaks in Sequoia-Kings Canyon NP with car camping in Giant Sequoia Nat'l Mon. Part of an "old-timers" series, the trip will emphasize renewing acquaintances with longtime climbers and welcoming newcomers. Extended happy hours promised. Camp Fri and Sat nights at USFS's Stony Creek CG along Generals Highway. Separate trail climbs Sat of Little Baldy (8044') and Big Baldy (8209') with total hiking 7.6 miles and 1300' gain. Separate trail climbs Sun to Buena Vista Pk (7602') and Park Ridge LO (7540') with total hiking 9 miles and 1100' gain. Free time to ascend Buck Rock LO (8502') via its 172 steps. Send sase with H&W phones and email address to Asst Ldr: JERRY KEATING. Ldr: GORDON MACLEOD. Asst Ldr: BARBARA LILLEY.

Sep 11-13 | Fri-Sun

SPS

I: Marion Peak (12,719) Backpack over Tabouse Pass (6400' gain) to camp at Kings river. Climb class 2 Marion on day 2, day 3 backpack out. Send SASE, \$5 permit fee, recent experience and conditioning, carpool info and e-mail to Ldr: LARRY TIDBALL. Co-Ldr BARBEE TIDBALL.

Sept. 19-27 | Sat–Sun

SPS

M: Evolutionareapeaks; McGee, Goddard, Huxley, Black Giant, Charybdis, Scylla, McDuffie, etc. Week long peak bagging in the Evolution region. Approach may involve

backpack over rough trailless pass. Climbs include 3rd class. Send SASE with resume w/ \$5 permit fee to leaders: BARBEE & LARRY TIDBALL

Sept 20 - Deadline for LTC Seminar application

Sep 27 | Sun LTC, WTC, HPS, DPS, SPS I: Grinnell Ridge Navigation: Navigation noodle in San Bernardino National Forest for either checkout or practice to satisfy Basic (I/M) or Advanced (E) level navigation requirements. Send email/sase, contact info, navigation experience/training, any WTC, leader rating, rideshare, to Ldr: ROBERT MYERS. Asst: HARRY FREIMANIS

MR: Mt. Winchell (13,775'): The Donut Peak! Sat backpack to Sam Mack Meadow 6.5 mi, 3500' gain, Sun climb Winchell's East Arete via Thunderbolt Glacier 4 mi, 2500' gain rt. Then return to camp and pack out to cars. Trip restricted to Sierra Club members with experience on exposed third class rock at altitude. Helmets, ice axe, and crampons required. Send SASE/ESASE with experience, conditioning, climbing resume, medical form, phone and carpool info to Ldr: GARY SCHENK. Asst: JOHN CHESLICK

Sep 30 | Wed LTC, WTC M/E R: First of 4 climbing workshops. Today's indoor evening workshop of 4 hours reviews ropes, knots, harnesses, helmets, and basic climbing gear in Pasadena. Based on book: "Mountaineering Freedom of the Hills, 7th edition"; today: Chapter 9. Open to climbers who are SC members and have some climbing experience. As space is

limited priority will be given to participants who commit to all four workshops. Send or e-mail SC#, resume, phones to Ldr: DAN RICHTER. Asst: PAT MCKUSKY

Oct 3 | Sat **Leadership Training Seminar:** Become a qualified Sierra Club Leader. Registrar: STEVE BOTAN

Oct 3 | Sat LTC, WTC M/E R: Belaying - 2nd of 4 climbing workshops. Today, at Stoney Point focus on belaying & principles of anchor building. Based on Chapter 10 of the book: "Mountaineering Freedom of the Hills, 7th edition". See trip write-up for Sep 30.

Oct 10 | Sat

I: Mt Lowe (5603') Beginning Navigation
Clinic: 4 mi, 500' gain. Spend the day oneon-one with an instructor, learning/practicing
map and compass. Beginners to rusty old-timers welcome. Not a checkout, but it will help
you prepare. Many expert leaders will attend;
many I-rated leaders started here in the past.
Send sase, phones, \$25 deposit (Sierra Club,
refunded at trailhead) to Ldr: DIANE DUNBAR. Co-Ldr: RICHARD BOARDMAN

Oct 9-12 | Fri - Mon

M: Kern Pt. (12,730'), Picket Guard Pk. (12,303') Day 1 back pack over Shepherd Pass 10 mi 6600' gain. Day 2 descend to Kern River and then climb Picket Guard. Day 3 climb Kern Pt, and start backpack out. Day 4 over Shepherd Pass and out. Strenuous hike with well conditioned climbers, some 3rd class. Send SASE with resume w/ \$5 permit fee to leaders: LARRY & BARBEE TIDBALL

Oct 10 | Sat LTC, WTC M/E R: Advanced Mountaineering Program – Rappelling. 3rd of 4 climbing workshops. Today, at Stoney Point in Chatsworth, focus is on rapelling. Based on Chapter 11 of the book: "Mountaineering Freedom of the Hills, 7th edition". See trip write-up for Sep 30.

Oct 17-18 | Sat -Sun LTC, WTC M/E R: Advanced Mountaineering Program – Rock Climbing Techniques and Anchors - Last of 4 climbing workshops. This weekend completes the series of AMP workshops, at Joshua Tree National Park and focuses on climbing and anchors. Based on Chapters 12 & 13 of the book: "Mountaineering Freedom of the Hills, 7th edition". See trip write-up for Sep 30.

Oct 18 | Sun LTC, WTC, HPS, DPS, SPS I: Indian Cove Navigation: Navigation noodle at Joshua Tree National Park to satisfy the Basic (I/M) level navigation requirements. Send email/sase, contact info, navigation experience/training, any WTC, leader rating, rideshare, to Ldr: Robert Myers. Asst: Phil Wheeler

I: San Guillermo Mountain (6602'): Join us for DAN RICHTER'S LIST FINISH on this lovely little peak in the Los Padres NF. After a leisurely climb (2 miles round trip, 800' gain), we will repair to the campground to feast and celebrate. Meet 9 AM east of the gas pumps at Flying J truck stop, Frazier Park exit from I-5 about half an hour north of Santa Clarita. Leader: DAN RICHTER Assistants: ASHER WAXMAN, TINA BOWMAN, MARY McMANNES

Oct 30 – Nov 1 | Fri-Sun LTC, Harwood Lodge, WTC

C: Wilderness First Aid Course: Runs from 8 am Fri to 5:30 pm Sun. Fee includes lodging, meals and practice first aid kit. Proof of CPR within previous 4 years required to enroll. Fee \$205 with SC#/\$215 non-member (full refund through Sept 25). For application contact Ldr: STEVE SCHUSTER

Nov 21 | Sat LTC, SPS, DPS, WTC E/M: Stoney Point Rock Workshop/ Checkoff: This intermediate and advanced workshop is based on the rock requirements for M and E leadership. Checkoffs for M and E rock must be pre-arranged. It is a restricted trip; to participate you must be a member of the Sierra Club and have suitable rock climbing experience. Helmet and climbing gear required. Email or send climbing resume, completed medical form (2 copies include SC# on form), address and phone to ldr: RON HUDSON. Co-ldr: GREG MASON

I: Mt Lowe (5603') Beginning Navigation Clinic: 4 mi, 500' gain. Spend the day one-on-one with an instructor, learning/practicing map and compass. Beginners to rusty old-timers welcome. Not a checkout, but it will help you prepare. Many expert leaders will attend; many I-rated leaders started here in the past. Send sase, phones, \$25 deposit (Sierra Club, refunded at trailhead) to Ldr: DIANE DUNBAR. Co-Ldr: RICHARD BOARDMAN

Dec 13 | Sun LTC, WTC, HPS, DPS, SPS I: Warren Pt Navigation: Navigation noodle at Joshua Tree National Park for either checkout or practice to satisfy the Basic (I/

M) or Advanced (E) level navigation requirements. To participate, send email/sase, contact info, navigation experience/training, any WTC, leader rating, rideshare, to Ldr: ROBERT MYERS. Asst: HARRY FREI-MANIS

Jan 9 | Sat LTC, WTC, HPS, DPS, SPS I: Warren Pt (5103'): Practice navigation for Sunday's checkoff on this 6 mile rt, 1300' gain hike in the pinyon pine and juniper region of western Joshua Tree National Park. We will take a cross-country route to Warren Pt and practice micro-navigation skills along the way. Send email (preferred) or sase, with contact info & recent conditioning to Ldr: ROBERT MYERS. Co-Ldrs: ADRIENNE BENEDICT, ANN PEDRESCHI SHIELDS, JANE SIMPSON

Jan 10 | Sun LTC, WTC, HPS, DPS, SPS I: Warren Pt Navigation: Navigation noodle at Joshua Tree NP for either checkout or practice to satisfy the Basic (I/M) or Advanced (E) level navigation requirements. To participate, send email/sase, contact info, navigation experience/training, any WTC, leader rating, rideshare, to Ldr: ROBERT MYERS. Asst: HARRY FREIMANIS

Jan 23 - Deadline to sign up for Banquet. See below:

Jan 30 | Sat SPS

Annual Banquet: Join your friends & make plans for a new year of climbing in the Sierra. PAUL GARRY, accomplished international mountaineer and SPS member, will give a presentation of his climb of Cho Oyu, summiting in October of 2008. Coordinator, HENRY ARNEBOLD.

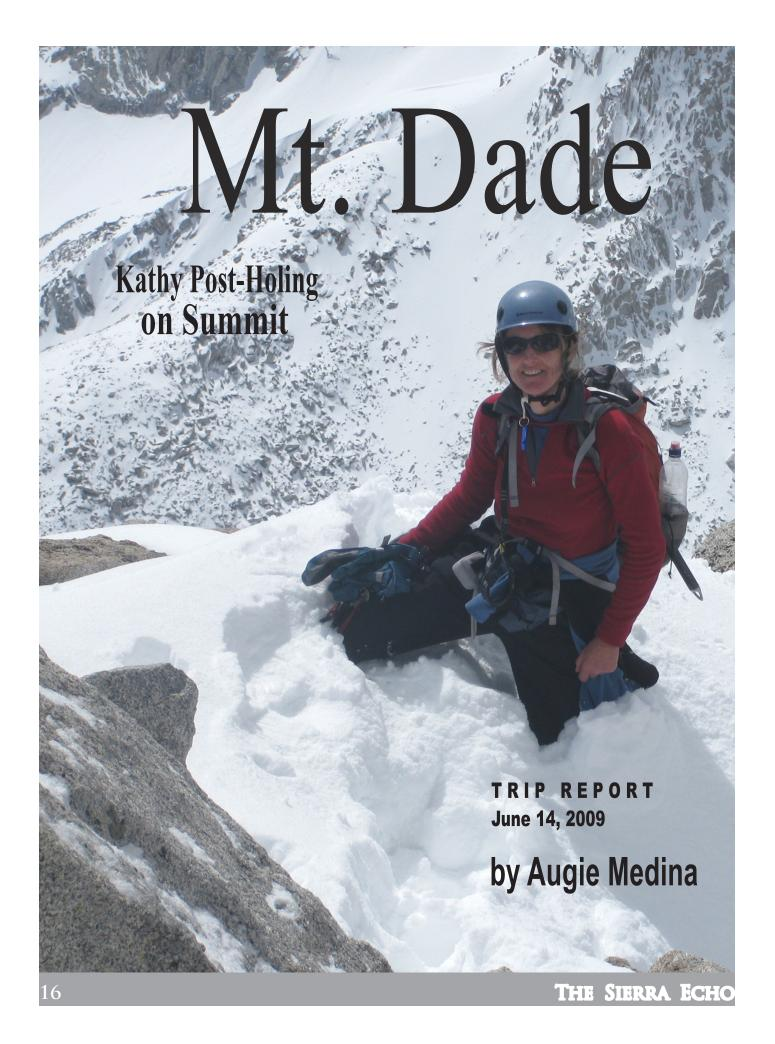
Jan 30 | Sat LTC, SPS, DPS, HPS M/E: Local Baldy Snow Practice: Come review snow climbing, rope travel, ice axe, and snow anchors. Practice your skills or brush up on new techniques. Especially for aspiring M & E leader candidates. Restricted to SC members with prior experience with the ice axe. Lack of snow may cancel. Send sase or email with SC#, climbing resume, phone # to Ldr: NILE SORENSON. Co-ldr: TINA BOWMAN

Feb 13 | Sat LTC, SPS, DPS, HPS M/E: Local Baldy Snow Practice: Come review snow climbing, rope travel, ice axe, and snow anchors. Practice your skills or brush up on new techniques. Especially for aspiring M & E leader candidates. Restricted to SC members with prior experience with the ice axe. Lack of snow may cancel. Send sase or email with SC#, climbing resume, phone # to Ldr: NILE SORENSON. Co-ldr: DOUG MANTLE

Apr 17-18 | Sat-Sun LTC, WTC, HPS, DPS, SPS

I: Indian Cove Navigation: Navigation noodle at Joshua Tree National Park to satisfy the Basic (I/M) level navigation requirements. Sat for practice, skills refresher, altimeter, homework, campfire. Sun checkout. Send email/sase, contact info, navigation experience/training, any WTC, leader rating, rideshare, to Ldr: ROBERT MYERS. Asst: HARRY FREIMANIS





Mt. Dade Through the Hourglass



Weather Thwarts Abbot

Mid-June in the Eastern Sierra Nevada. Things didn't look hopeful for tomorrow. Light snow showers had persisted all day and for all we knew, would get heavier during the night. Our party of eight (a Sierra Peaks Section outing led by Kathy Rich and Alexander Smirnoff) was camped in the Treasure Lakes area where good tent sites are hard to come by.

Earlier in the day, we had set out in the early afternoon toward Mt. Abbot. But the snowfall slowed our big group down considerably. We got to about

12,000 feet, where we had a mini-lunch break as the sky continued leaking white flakes and the clouds blanketed any view. On the descent back to camp there was lots of post-holing, often to thigh level. We all had our turn practicing that familiar embarrassed look as you awkwardly try to liberate yourself from the grip of the hole you've sunk into. No way to make that self-extraction look graceful.

We had been on the go all day, packing in from the Mosquito Flats trailhead, setting up camp in the snow, preparing summit packs, and then making a go at Abbot. The white stuff was still coming down steadily upon return to camp. I was spent. It was cold. I retreated to my tent, fired up my Jetboil in



the vestibule and prepared a bowl of spicy mashed potatoes with cheese topping. Even the food didn't rejuvenate me. I mustered enough effort to prepare my pack for tomorrow and to find a place for my bear canister upslope from the tent.

The wind gusted and the snowfall continued. I didn't relish the thought of having to get up in the middle of the night to toss snow off the top of the tent. I put my camera and a full water bottle inside my sleeping bag and called it a day. Luckily, it stopped snowing during the night.

A Come Hither Day

Islept fairly well and 5 a.m. came fast. So hard to get out of the bag and don boots and gaiters. Harder still to get cold, stiff body through the tent opening and out to meet the frigid morning. Turns out that half our party was not ready for this ritual (actually, one person had gone back to the trailhead the previous evening because he had come for Abbot and we hadn't gotten her). So only four of us departed Camp Frigid toward the Hourglass Couloir. The mountain gods had arranged for the weather to clear and we would even get some sun.

We moved fairly fast and got to the bottom of the couloir in less than an hour. There certainly would be no need for crampons today. The snow was fresh, soft and in too many places, post-hole deep. Those conditions make obviously for greater effort in breaking trail than with hard pack. The four of us took turns leading and we worked diligently for each of those 1,000 feet of ascent.

At last we reached the cirque at the top of the couloir. Altimeters read 12, 800' or thereabouts. We hung a big right and started up the ridge leading to the summit. This

was mixed terrain; lots of slippery, wet rock and deep wells next to large boulders to entrap a careless leg. We encountered a sole 20 foot section where we got some very hard snow below the surface fluff and made us consider strapping on crampons. But the leader at that point managed to kick adequate steps for everyone to follow comfortably without additional aid.

The ridge gets you to a point where it appears the summit is right in front of you, but in fact isn't. We went left around this "false" summit and continued up until we reached the high point on the ridge. The views from the summit were your standard magnificent Eastern Sierra panorama. The main attraction was the eye-candy that is Bear Creek Spire. She always looks "hot," beautiful shape and all.

After a few minutes on top, including leafing through and signing the register, we hurried back down the ridge in anticipation of an exhilarating glissade down the couloir. Everyone got their slippery pants on and away we went. It was as much fun as we expected. An hour and a half to get up the couloir and just a few minutes to get back down. Where is the balance in mountaineering?

Alas, Back to the Blackberry and Twitter

We were back to camp just after noon time and regaled the three that had stayed back with tales of daring and adventure. Then the mundane world reappeared and we had to undertake the tedious task of breaking camp. My pack felt heavier on the way out than coming in and the 4 or 5 miles back to the trailhead seemed endless. But within an hour of reaching the cars, we had all converged on a pizza joint in Bishop to gorge on fat calories and watch part of the Laker game. Life is good.




A couple of days away from Blackberry vigilance and Twitter restoreth the soul.



Hourglass Couloir seen from near camp

View from Mt. Dade's summit



Origin of the Sierra Challenge and a First: Dayhiking the SPS List!

Introduction by Ron Hudson


For nine years now, Bob Burd has organized the Sierra Challenge, which is ten days in a row of dayhikes of challenging peaks in the Sierra Nevada. I have participated in a few of them; but by no means every peak of the event, as only a few of the fittest and most motivated are able to do this.

The challenge for me is to do some of the peaks at least, and to attempt to keep up with the lead group. It is a motivation to keep in top shape beforehand and to hike enough to improve one's fitness. It is fun to get together with the others, however tired we may be afterward, and chat about our adventures. Bob also includes in the Challenge a few peaks that most SPSers have not heard of, such as Wahoo and Two Eagle Peaks.

This year's Challenge hikes ranged from 16 miles, 4,900' of gain to a daunting climb of Marion Peak-30 miles and 11,600' gain (but Bob, superbly fit, was successful in 16 hours). Bob organizes the event to a T, putting in many hours on maps, descriptions, and selection of the included peaks. I have seen him back at the motel in the evening after his hike with a finished report for that day and photos that he and others took, all downloaded to his website.

Bob also records everybody's success and time on a spreadsheet for all to view (see the website at: http://www.snwburd.com/bob/challenge/2009/index.html). There are 'awards' too, such as the Yellow, Polkadot, Green and White Jerseys. A Wall Street Journal article was written on Bob Burd and the 2005 Challenge: http://www.snwburd.com/bob/challenge/2005/wsj.htm. Other Challenge discussions appear in a thread on SummitPost.org: http://www.summitpost.org/phpBB2/viewtopic.php?t=45012.

Bob told me he has climbed more than 1200 peaks,



Ron Hudson, first atop West Vidette during the 2007 Sierra Challenge

not just in the Sierra. It is his belief that with enough effort, any peak in California could be day-hiked. Bob's "Sierra Travels" website has detailed trip reports for all his climbs: http://www.snwburd.com/bob/. He also has an active Yahoo! group, the "Sierra Scrambles" that anyone can participate in: http://groups.yahoo.com/group/sierrascrambles/.

Bob is close to finishing the SPS list (8 remaining as of this writing), all as dayhikes. His hiking partner, Matthew Holliman, finished dayhiking the SPS List on August 7, 2009, on The Hermit. A first and an amazing achievement. Hats off to Matthew! Bob has graciously written the following article for the Echo since a few of us, including myself, Kathy Rich and Dan Richter, felt that it would be of great interest to the membership. It is about Matthew, Bob's quest and the history of the Sierra Challenge.

The Sierra Challenge; Matthew Holliman First to Dayhike the SPS Peaks List

by Bob Burd

ometime around 1994 at the ripe age of 34, I dis-Ocovered RJ Secor's bible on Sierra peakbagging, and like many enthusiasts before me I became interested, eager, and eventually obsessed with the seemingly limitless opportunities presented by the Range of Light. The discovery of the SPS list further strengthened my resolve and I methodically went about seeking out peaks from the list, at first looking for class 1-2, then class 3, eventually taking rock climbing classes with Yosemite Mountaineering School to allow me to reach some of the more technical summits. With friends in the summer of 2000 I visited Mt. Clark, the Palisades, and Mt. Clarence King carrying backpacks loaded with overnight and climbing gear. I found the climbing and the summits superb, but the hikes in and out with 60lb packs a painful chore. There had to be another way.

In Dec of 2000 I did a 30mi, 8,000-foot gain dayhike to Ventana Double Cone in the Santa Lucia Range, a hike I was told beforehand couldn't be done in a day. It was after this that I turned my attention to long dayhikes in the Sierra and conceived the idea of the Sierra Challenge. I'd read of long efforts to climb the CA and CO fourteeners by the likes of Hans Florine and Ted Keizer, but having sleep deprivation as part of the equation just didn't appeal to me. I picked the easiest SPS Emblem peaks to be climbed one each day, for ten consecutive days. I got a dozen folks to join me that first year, though most of those were interested in the second to last day's visit to Mt. Whitney. For the most part there were just two of us on the other days, and for most of those I was the only one to summit. I managed to summit 9 of the 10 peaks and declared it a success despite the low turnout.

In subsequent years the list of participants grew. The list of "Challenge Peaks" as they became called, changed each year, generally taken from the SPS list, but others as well, always peaks I had never summited. From the beginning the Challenge was a thinly disguised excuse to allow me to dayhike the SPS list. A dayhike was initially defined as not being on the trail at midnight, but later more loosely defined as 24hrs or less.



Bob Burd on the summit of Apeture Pk during Sierra Challenge, August, 2007

In 2003 I first heard of Matthew online when I found that he had duplicated my long outing to Ventana Double Cone. Here was a guy 11 yrs my junior who liked a little suffering with his hikes, I thought. We met in the Spring of 2003 and did a few long hikes together, and then Matthew participated in 8/10 days of the Sierra Challenge that summer. It was a brief courtship before we became regular climbing partners. I talked with him about my vision of dayhiking any peak in CA, using the SPS to prove out the possibility, and he soon found himself swooped into the vortex. At the time of our meeting I had 82 SPS peaks to his small handful, and had considerably more experience. Having a family and career, I never really expected to be able to finish the SPS list, but I was happy to have someone to carry out this important mission and I encouraged him profusely.

Matthew met veteran Doug Mantle on Round Top in the Fall of 2002. At the time, Doug was working on setting the record for the most SPS peaks climbed in a year. Having done 88 at that time, Doug had hoped to do 100 before the year was out. Matthew decided to pursue this record in 2004 in a determined fashion. With no family and a flexible school/work schedule, Matthew was out every weekend the entire year. He pursued peaks in the Tahoe region in winter

by snowshoe, then moved to the Southern Sierra in early Spring. All of the summer and much of the Fall was spent in the High Sierra, relentlessly ticking off one peak after another. By the end of the year he had summited some 120 SPS peaks, 101 of which he had never summited before. I joined Matthew as often as I could, but by the end of the year he had already caught up to me in the total number of SPS peaks


climbed. Having run out of SPS peaks to pursue when the first snows hit, Matthew turned to the DPS list and drove out to Death Valley and Mojave on the weekends to pursue more opportunities. A year later he would have me joining him in this pursuit as well.

Much effort was spent before a long hike in determining the optimal route. It was not always obvious from reading trip reports what the best way to dayhike a peak was. TOPO! software indispensible became to both of us in plotting courses for distance and elevation gain. Starting times were chosen to allow long trail approaches by headlamp for cross-country portions. Over the years we have become very good at estimating the time a

hike will take before we actually do it, but of course sometimes we are surprised and find conditions harder than we'd imagined.

2005 found Matthew pursuing deeper peaks to the more remote areas of the range. Perhaps the most impressive of the season was a 23hr solo outing to Finger and Tunemah Peaks, two of the hardest on the list. Suddenly it seemed that not only was it possible to

dayhike the whole list, but Matthew was going to be the one to do it. A few years earlier he was slower on both trail and cross-country than myself, but by now his pace on trail would easily outdistance me and I would have to wait for the cross-country talus and boulder fields to catch up. A few years later and I could no longer keep up with him even on the cross-country.



and maximum daylight Ron Hudson climbing summit block on Two Eagle Peak for cross-country portions. Over the years we David Alexander, Karl Fieberling, Adam Jantz

There were a few peaks ■ that caused us some trepidation beforehand, and these we gave more preparation and treated more cautiously. In 2006, along with fellow climber Rick Kent, we made the first dayhike of Black Kaweah via an involved route out of Mineral King over first Glacier, then Hands and Knees Pass, down through little Lakes Valley and into the Big Arroyo. We would follow this route in subsequent years to reach Mt. Kaweah and then Red Kaweah, by which time we found we could reach the Big Arroyo in only five hours. One of the last of the "dangerous" peaks we tackled was Devils Crags. In 2007 Jeff Dhungana joined Matthew and I on this effort out of South Lake via Bishop Pass. 35mi, nearly 10,000ft of gain and some old school class 4 had us wary of

our chances. Excellent weather made our journey over Bishop Pass, down to the Middle Fork of the Kings River, and the hike up to Rambaud Pass enjoyable. A short rope was used on one section of the traverse above Rambaud Pass, but for the most part we found it a highly enjoyable scramble. The hike back out of LeConte Canyon was difficult but managed, and we were elated with our success after nearly 18hrs of effort.

Bob Burd (above) & Matthew Holliman (below) near crux on Devils Crags, August 2007



The most difficult SPS peak to dayhike is undoubtedly Picket Guard deep in the center of Sequoia NP. Matthew first attempted this mid-August of 2007 via Kaweah Gap and Pants Pass out of Crescent Meadow. Having crossed Pants Pass and making his way too slowly over rough terrain, Matthew turned around after 11hrs of effort fearing he'd never make the 24hr time limit. His successful second effort was via Whitney Portal over Trail Crest, a demanding 52 miles with 17,000ft of gain, thankfully mostly on trail. A slice of pizza every 1,000ft of the 5,000-foot climb back out of the Kern drainage helped get him back to Trail Crest and eventually Whitney Portal - in 23.5hrs.

An early retirement gave me more time in the mountains and helped me make steady progress in catching up to Matthew in 2007 and 2008. By the end of the year I had only 21 peaks left to climb to Matthew's remaining five. I had whittled this to 16 by the time the 2009 Challenge started in August, but by then Matthew was down to a single remaining peak. Matthew's list finish was The Hermit, which he climbed with three others on the first day of the 2009 Challenge (Aug 7th), culminating six years of steadfast devotion to the quest.

ver those years we have gathered a band of likeminded climbers who have joined us on these long journeys in the Sierra and many other ranges as well. Matthew and I have enjoyed meeting up with a number of SC veterans including Ron Hudson, Doug Mantle, Tina Bowman, Patty Rambert, Elena Sherman, Scott Sullivan, Kathy Rich, and others. We'd like to thank the entire club for their guide books and informative trip reports without which this endeavor could not have been possible. Over nine years the Sierra Challenge has had more than 150 individuals participating, ranging from 16 to 64yrs in age. This mixing of the generations is one of the more cherished aspects of the Challenge. It has proved an excellent venue to introduce the SPS list to a new generation of climbers who are likely to keep the flame alive for years to come.



L-R: Tom Becht, Matthew Holliman & Glenn Gookin celebrating on The Hermit, August 7th 2009; photo by Tom Becht

July 3-5th, 2009

SPS climb of

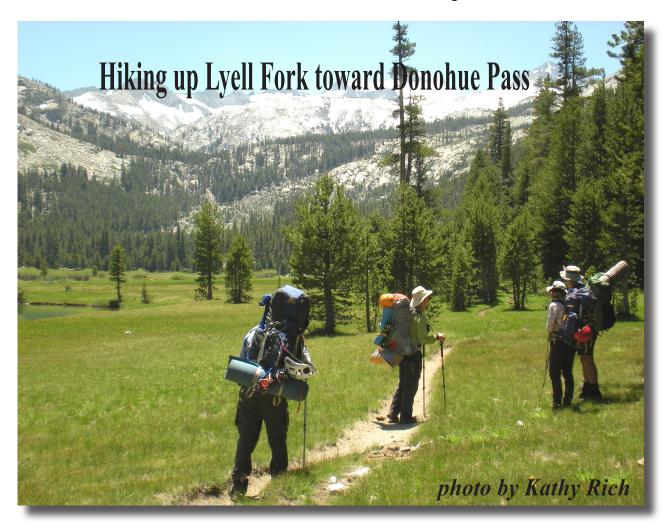
Mts Lyell and Maclure

Kathy Rich and Ron Hudson, leaders

A group of 7 of us met at the parking lot near Tuolomne Lodge on Friday morning: Mary Jo Dungfelder, Gary Schenk, Keith Christensen, Matt Hengst, David Sha, and leaders Kathy Rich and Ron Hudson.

We started hiking at 9am and proceeded about 12 miles on the John Muir Trail up Lyell Fork to where it veers left at a lake below Donohue Pass. It was a beautiful morning and the meadows were

green and lush. There were a few wet areas by side streams in Lyell Canyon but no problems traversing them. One lake outlet necessitated our removing shoes and wading in the ice-cold water.



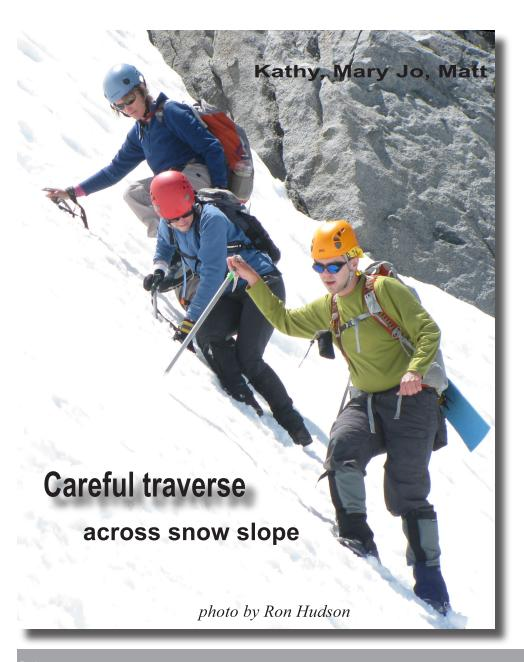
Whad hiked 900 miles since the Mexico border. You could pick them out by the way they looked with light packs and lean bodies. Mary Jo and Gary were delighted to recognize a number of them that they had met while hiking the first 100 miles of the PCT after the kickoff in San Diego County in late April. We left the JMT at about 10,500' and proceeded south up the drainage to camp at 10,800', arriving at about 6pm. At 6am the next morning we left for a day of climbing adventure. We didn't know just which route we would do because snow conditions affect considerably the routes on the north side. But we were all prepared with helmet, ice axe,

crampons; and a rope, slings, and carabiners.

Our route was rock and meadows at first, then solid snow up to the Lyell-Maclure col. Much snow remained on the north sides; it had dumped in a storm about a month before. The snow conditions were good, no big suncups and an inch of softer snow on a harder surface. First on the agenda was Mt Lyell—an emblem peak. We angled toward steps in the snow of a steep, mostly snow route. However the steps were old, rounded and icy. The rock had an imposing cliff band part way up. Otherwise it mostly looked 3rd class. The safer route appeared to be the rock route that goes up the north side of

the arete from the notch, and then through the cliffs. As we got closer to the rock, there appeared to be some zig-zagging ledges among the cliffs.

We got on the rock from the snow and shortly encountered a step 15-20 feet high, class 3-4 rock. Ron climbed it, found a good spot for an anchor and belay, and belayed each of the others up. Above that it was class 2 and 3 with some exposed sections. Kathy led much of that. One of the group left his largish pack at the bottom to facilitate climbing. There was an additional snow area where we used our ice axes, and more class 3 rock, but we all summited at 11AM. Instead of the rock, the snow where the old steps were east of the rock rib from the col appeared to be a more direct and safe way down if the snow had softened enough. There was a good runout. Ron went down the rock and checked



out the snow by stepping on it. Sure enough, it was softer and appeared safe. He enlarged the steps in the firm snow, as did the others in turn. We mostly backed down the steep slope, protected by frequent secure ice axe placement.

Back at the col, we started up Maclure. We went up a few hundred feet of snow with our ice axes and then got onto the 3rd class rock. It was a matter of finding the best route among the blocks, steps, and ledges. A few ducks previously placed were useful in spots. Some exposed but easy third class shelves were encountered. All summited at about 3pm. Then we carefully came back down the class 3 rock. The rest of the way downhill was all on snow; we had fun glissading parts of it. Some suncups slowed things a bit, but we got back to camp at 5:30pm.



We hiked back down Lyell Canyon to the cars the next morning. An enjoyable trip! For more photos of the trip see: http://s122. photobucket.com/albums/o251/rvisit/LyellMaclure/




On summit of Mt Lyell – left to right - Mary Jo, Ron, Matt, Keith, Kathy, Dave, Gary

Brett near top of the Leaning Column pitch

TRIP REPORT

16 May 2009



Sorry - the elevators aren't running today, and not tomorrow either!

In far NE Wyoming, Devils Tower, not counting various Native American legends, was first climbed in 1893 by, get this, local ranchers Ripley and Rogers as part of a big 4th of July celebration. . .

Vaguely similar to the aided first ascent of Half Dome in Yosemite in 1875, these enterprising and daring dudes fashioned a "ladder" by driving twofoot wooden stakes into one very long crack up a column. The ladder was last climbed in 1927, and only fragments high up can be seen today.

The prize for the pioneering free ascent of the tower fell to the legendary Fritz Wiessner in 1937, placing

a single piton. The following year Jack Durrance put up his adjacent route. Then Jack was unexpectedly summoned from New England by the park rangers in October 1941 – to rescue a renowned parachutist who had landed on top of the tower, but not his 1,000' rope! Durrance pulled it off, in spite of wet and icy conditions, after the lonesome dude had spent six days topside (with food drops). The most widely known landing, of course, occurred in 1977,

as documented in "Close Encounters of the Third Kind." Lots of people seeing it were convinced that Hollywood had invented the improbable "Devils Tower" for the film. And then there are those few tourists who still ask if there's any evidence remaining of the landing! Great history of DT here:

http://www.nps.gov/archive/deto/first50.htm

The Durrance is climbed far more than any other route not only because it's among the lowest rated, but especially due to its inclusion in Roper and Steck's "Fifty Classic Climbs of North America," 1979. [Of the fifty, I had long ago climbed (and later led) the East Face of Mt Whitney. In 2006 my climbing partner Brett and I climbed the Upper Exum on the Grand Teton, though not the much longer Exum Direct.] Good Durrance Route beta here: http://lamountaineers.org/NAC/browserf/climbs/devtdur/beta.htm

Brett and I were primed to climb the classic Durrance Route on Devils Tower last summer. Then the raptors uncommonly, and unkindly, decided to nest on the south face, thus shutting it down for a couple of months. Then our Oct 10th date was cancelled the day before we would have departed home due to early snowfall. So, we eventually settled on mid-May of the new year.

From the get-go we planned to use a guide, a first for both of us. The Durrance is nominally one of the "easiest" of over 200 routes on the tower, but at 5.7 and with some long off-width cracks, neither of us felt competent to lead it. [Sure, \$205 each isn't cheap but at least you don't have to sweat what pro to carry or wonder if you're still on route.] Most of our practice climbs last summer in Boulder Cyn, Eldorado Cyn and Lumpy Ridge in RMNP were face climbs, as it's not so easy to find many low-level crack climbs in Colorado. [I had done a lot of crack climbing in Joshua Tree, about 15 years ago.]

It was touch-and-go as to whether the south face would actually open on its regular May 15th start date. Finally, the day before our departure the ranger called to say we were good-to-go, having so far spotted no falcon nesting activity there. Brett

and I drove up from Boulder, about 7.5 hours and 400 miles. It had been a somewhat rainy day at the tower, though clearing up when we arrived in late afternoon.

I called our guide, Andy Petefish [TowerGuides. com], and he stunned us with the news that two other guys needed to join us, as they had been rained out that day. Good grief – five on rope! Won't that take forever, I'm thinking. And it certainly didn't help matters when he added that they were from Arkansas – one of those flat states along the Mississippi. So be it. It did help when we later ran into the climbing ranger, who said that Andy was a great guide (he has guided for him some) and that he was allowed to have up to four clients on a rope.

We all converged at 0600 Saturday in the Visitor Center parking lot. Ben and Jason "acted normal" enough, and Brett and I tried to act normal/fearless too. But I was just relieved and grateful at not having to carry one of our two heavy ropes. [Hey, these three guys are all in about their midthirties, while I'm visiting my mid-sixties.] Andy has been guiding at DT way longer than anyone, and he has put up the only 5.13 route. He's reasonably easy-going, as long as you don't cross him. We would discover it's reasonably easy to cross him! He always wanted us to "stay focused." Hey, we know how to focus and banter at the same time – so get over it. It all worked out well, and Andy's a very safe and competent guide.

Be sure to check out my photo gallery of our climb (includes some video):

http://gnarlybill.smugmug.com/gallery/8250941_ WdaF8#543370387 kspXz

As planned, we would be first on the route, even as we waited about an hour below the first pitch so that our part of the world could warm up a bit. Fortunately for us, the Durrance route gets lots of sun. [Not so fortunate, though, if you're climbing midsummer with 100+ degrees] With temps later in the mid-to-high 60s, we had excellent weather with no storm tones.

We were a quick study for Andy: Ben was assigned to second him and clean the pro, followed by Brett, then me (the weakest), with Jason at sweep. A key timesaving technique would have Andy belaying two of us at once on separate ropes – one climber below the other. The first pitch, the Leaning Column, is 80' & 5.6. It was a good test piece for openers. The crux pitch follows – the Durrance Crack:

72' & 5.7. One stems between a narrow vertical crack on the left and an off-width crack on the right – eventually having to commit to the right to exit (or grow very long legs). [Off-width means the crack is too large for good hand/foot jams, but too small, say, for chimneying – in other words, it sucks big time.] One could well imagine that the tower, rising 1200' above the Belle Fourche River, is tottering on



<u>Photos L-R:</u> Pulling out the helmets now, & we'll all rope up together for the steep 3rd-4th class approach to the actual start of the climb; Jason eager to head on; Ben hanging loose; Brett's great shot of Bill with DT shadowed below him; Photo lower right same caption as upper left

collapse, like stacked dominoes, with the long narrow columns irregularly peeling off. Well, Devils Tower is actually pretty much unchanged through human history, and the secure hard rock is a climber's delight.

Man, I was having a great time – except for the hard pitches. I'm more used to rock climbing with my legs than my arms, and lately much more on face than crack. Jason at the bottom definitely helped out Brett and me in spotting good foot/hand

placements. As the route had just opened the day before with wet weather, we were likely the first team on the Durrance in quite awhile. Andy encouraged us to pull out the patches of new grass

growing in the cracks, as stepping on them can definitely "un-stick" your shoes. Worse yet is stepping into a dark off-width crack and smearing your sole with pigeon crap.

The next three pitches [Cussin' Crack: 30' & 5.5; Flake Crack: 40' & 5.5; and Chockstone Crack: 40' & 5.4] were fairly

short – thankfully, as my upper body strength was ebbing. A couple of times I came upon an old piton that called me by name. I had no qualms in using it

for a handhold or in hitching it with a sling. Watching from his belay stance, at one point Andy shouted down, "If you're going to cheat, you might as well use a biner." I suppose I could have said something about his mother, but I simply took it as friendly advice and clipped in - besides, it's generally not a good idea to mess with your belayer. Two or three times I came off and simply rested on suspension.

The 5th pitch (Chockstone Crack), having the lowest

rating at 5.4, should have been the easiest, but by now it was my hardest as I struggled for traction and adequate holds ... until Andy unexpectedly provided serious "tension" and I made it past my crux. "YES!" The short 15' Jump Traverse was definitely an awkward move, as one has to turn a sharp corner over big air. Surprisingly, it's rated 5.6 even if you aid with a piton - and 5.8 if you don't. That was a

no-brainer for me, but I trust Ben and Jason took the high road.

Noon and the first six pitches were now history – is

For this most amazing day
I thank you, Lord.

For the leaping greenly spirts of trees
And a blue true dream of sky
And for everything
Which is natural
Which is infinite
Which is YES!

by E.E. Cummings

that way cool or what! Although we still had plenty of fairly exposed ground to cover, we knew the rest of the climb would be a "walk in the park," or more accurately a walk through "The Meadows" followed by two steep 4th class chutes. At last, we all maxed out (5112') at about 12:45 pm. The top, about the size of a football

field, seemed smaller than expected, and it was also quite rounded rather than flat. Grand views extended in all directions, and it's easy to see why our lofty ae-

rie has been described as an "island in the sky."

tk time to hang-out for about an hour and let

Ok, time to hang-out for about an hour and let the sun start warming our part of the world. Our campground is down there, almost surrounded by the meandering river

Type departed our remote island after about a half-hour and soon began the first of four long rapps. Andy tied off an 85 m (280') rope so that, except for the last guy, two could rapp at the same time - one on each side This technique (140').too saved a lot of time. The anchor stances were a little tight for five, and one was very tight, but manageable. The walkoff point was reached

about 3:20 - and before long we were savoring killer brownies and frosty brews back near the cars.

It became evident early-on that Jason and Ben were great additions to our team, and they contributed so much to our overall enjoyment. Whether in the Ozarks of Arkansas or the Rockies of Colorado, we hope to combine more adventures together.

The Sierra Echo

VOLUME 53 | NUMBER 4 | OCT-DEC 2009

The Sierra Echo is published quarterly by the Sierra Peaks Section (SPS) of the Sierra Club, Angeles Chapter; this issue edited by Sara Danta

Publication dates are Jun 15, Sept 15, Dec 15 and Mar 15. All text submissions for publication, including trip reports, articles, etc., can be submitted in electronic format such as MS Word, WordPerfect, email (electronic format is preferable), or through regular U.S. mail. Photos may be submitted as electronic files (jpeg, tiff or Photoshop in a resolution high enough for print media) or submitted as prints or slides. If submissions are to be returned to you please include a return envelope with sufficient postage. All submissions should be sent to Sara Danta, 9741 Reseda Blvd, Unit 46, Northridge, CA 91324 or emailed to s_wyrens@yahoo.com.

Deadline for all submissions is three (3) weeks prior to the publication date.

The Sierra Echo is the property of the Sierra Peaks Section of the Sierra Club, Angeles Chapter. All rights reserved. The Sierra Peaks Secton maintains a website at http://angeles.sierraclub.org/sps.

<u>Subscriptions</u> \$10 per year, due by April 30. Subscribing to the Echo is a requirement for active membership in the SPS. Sustaining membership is \$25 per year and includes first class postage for members receiving hard copy Echos. Submit new subscription applications and renewals to the Section Treasurer Henry Arnebold, 2459 Escalante, La Verne, CA 91750; include your Sierra Club number. New applications received after Oct 1 are credited to the following

year. Only one ECHO subscription is necessary for multiple members of a family residing at one address. Contributions or gifts to the Sierra Club or SPS are not tax deductible.

Advertising Private activity announcements and advertisements are accepted at the following rates: Private trip announcements / \$1 for the first 4 lines and \$1 each additional line. Other announcements and product/service advertisements / \$1 per line or \$25 for half page space. Send copy and check to the Echo Editor, payable to SPS.

Address Changes Send to the Henry Arnebald; email *har-nebold@gmail* The Echo is mailed via 3rd class mail to all regular subscribers and will not be forwarded by the post office.

<u>Peaks List</u> Copies of the SPS Peaks List can be obtained by sending \$1 and a SASE to the section Treasurer Henry Arnebold, 2459 Escalante, La Verne, CA 91750.

<u>Missing Issues</u> Inquires regarding missing issues should be directed to the section Mailer Beth Epstein 4048 E. Massachusetts St., Long Beach, CA 90814.

Awards Send notification to Secretary Doug Ovens, address above. Awards merchandise is available through Patty Kline, 20362 Callon Dr., Topanga Canyon, CA 90290 and include Emblem pins (\$15) and SPS section patches (\$2). Make checks payable to SPS. All prices include sales tax.

Sierra Club, Angeles Chapter Sierra Peaks Section 3435 Wilshire Blvd., Suite 320 Los Angeles, CA 90010-1904

ADDRESS SERVICE REQUESTED

Non-Profit Org. U.S. Postage Paid Permit No. 36438 Los Angeles, CA